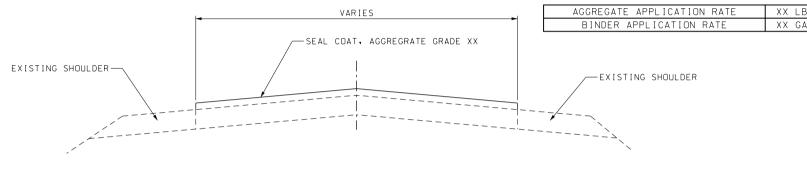
DESIGN DESIGNATION A.A.D.T - XXXX = XXXX V = XX M.P.H	MISSOURI HIGHWAYS AND TRANSPORTATION COMMISSION PLANS FOR PROPOSED STATE HIGHWAY	DESCRIP TITLE SHE TYPICAL S OUANTITIE TRAFFIC C
		BEGINNING END OF PRO APPARENT L EQUATIONS

TOTAL CORF NET LENGTH STATE LENG

		_	_	_	_	_	_	
INDEX OF SHEETS	S		NOT	S MED BE CI	ONS	IDEF		AND DATED.
RIPTION	SHEET NUMBER		4	CER DOCUM	ΤIF	IED		ELECTRONICALLY SEALED AND DATED.
CAL SECTIONS (TS) (1 SHEET)				ATE PI	00.04	050		ICALL
ITTIES (QU) (1 SHEET)				/13/				TRON
TIC CONTROL (TC)(4 SHEETS)	4-8	r	ISTR		5	M	0	ELEC
				COU		1		BEEN
				JOB	NO	•		HAS
		_	С	ONTRA	CT	ID.		
			F	ROJE	СТ	NO.		SHEE
				BRIDO	E N	10.		THIS
								IS PRESENT
		I ON						I S
		DESCRIPTION						SEAL
		DESC						A F
		DATE						
		I ON					102	195
		TAT				CAPI	AD 65	99-C
		SPOR				WEST	TY. N	7-00
		TRANSPORTATION	NO			105	ON CI	0
LENGTH OF PROJE	СТ		Ľ				JEFFERSON CITY, MO 65102	MUUU
NING OF PROJECT		AΥS	COMMISS				۳ ۲	- 404-
PROJECT		IСНW	ပ	Ň))	000	0 0 1
ENT LENGTH	MILES	ΗIX	r		1	Į	ِ أح	
IONS AND EXCEPTIONS:		SOUF		Σ				
		MIS	l			-	J	
CORRECTIONS ENGTH OF PROJECT								
LENGTH								
SEAL_COAT_01_Title_05_20)17.dgn 1:35	:27	PN	Л	3/	13/	201	28 18
	5 50						-	



TYPICAL SECTION

		те рг 137		D18			
	STRIC	COU	NTY	M HEE	0	J.	
	COM	JOB ITRA OJE		ID	•		E FULLO O
	BF	IDG	EN	10.			A THE AND ENDO
DESCRIPTION							A PRODUCT OF ALLO OF A FULLO OF A FULCTOR OF ALLO
DATE							
MISSOURI HIGHWAYS AND TRANSPORTATION		MODOT		105 WEST CAPITOL	JEFFERSON CITY. MD 65102	1-888-ASK-MODOT (1-888-275-6636)	

BS/YD ²	
SAL/YD²	

TYPICAL SECTION SHEET 1 OF 1

SEAL_COAT_02_Typical_05_2017.dgn

			С	ONSTRU	CTION SIGN	ING
SIGN NO.	SIGN	SIZE (in.)	AREA	QTY.	TOTAL AREA (ft.²)	DESCRIPTION
2 **	WO20-1	48 × 48	16.00	Х	XX.XX	ROAD WORK AHEAD
7	W020-4	48 × 48	16.00	Х	×ו××	ONE LANE ROAD AHEAD
8	W020-7a	48 × 48	16.00	Х	×ו××	FLAGGER (SYMBOL) WITH FLAGS
1*	GO20-1	60 x 24	10.00	2	20	ROAD WORK NEXT XX MILES (1) 2-XX MILES
26	GO20-2	48 × 24	8.00	2	16	END ROAD WORK
35	WO8-12	48 × 48	16.00	х	×ו××	NO CENTER LINE
53	G020-4	36 × 18	4.5	х	×ו××	PILOT CAR FOLLOW ME
57	W08-7a	36 × 36	9.00	Х	×ו××	FRESH OIL LOOSE GRAVEL ***
58	G020-4a	42 × 30	8.75	х	×ו××	PLEASE WAIT FOR PILOT CAR
(11)	WO3-4	48 × 48	16.00	х	XX.XX	BE PREPARED TO STOP
59	CONST-8	48 × 36	12.00	2	24	WORK ZONE NO PHONE ZONE
56	CONST-7	48 × 24	8.00	2	16	RATE OUR WORK ZONE
	GO22-1	21 x 15	2.19	х	×ו××	WET PAINT (ARROW PIVOTS)
616-10 CONSTRI	.05 JCTION SIGN	NS TOTAL			xxx.xx	

	STANDARD W		MARKING	PAINI 4
LOG MILE	LOG MILE	QUANTITY		REMARKS
		EACH		
	TOTAL			
NOTE: TEMPO WITH 620.10	RARY AND PER •	MANENT PAVE	EMENT MARK	KING SHALI

	STANDARD W	VATERBORNE	MARK I NG	PAINT
LOG MILE	LOG MILE	QUANTITY		REMARK
		EACH		
	TOTAL			
NOTE: TEMPO WITH 620.10	RARY AND PEF	RMANENT PAVE	MENT MARK	ING SHAL

* IF LESS THAN TWO (2) MILES, DELETE SIGN NO. 1.

- ** ADDITIONAL SIGN NO. 2 USED AS SHOWN ON TRAFFIC CONTROL SHEET 4 OF 5 AND AS DIRECTED BY ENGINEER.
- **** FRESH OIL/LOOSE GRAVEL SIGN SHALL BE PLACED AT THE START OF THE PROJECT. SIGNS SHOULD ALSO BE INSTALLED WITHIN 150 FT. AFTER THE INTERSECTION OF A STATE ROUTE. ADDITION SIGNS MAY BE INSTALLED WITHIN 150 FT. AFTER OTHER INTERSECTIONS, AS DIRECTED BY ENGINEER.

NOTE:

REFER TO STANDARD PLAN 616.10 AND 903.03 FOR SIGN AND SIGN MOUNTING REQUIREMENTS.

ITEM NO.	QTY.	DESCRIPTION
616-10.25	10	CHANNELIZERS (TRIM-LINE)
612-30.00A	Х	TRUCK OR TRAILER MOUNTED ATTENUATOR (TMA)

MOBILIZATION

1 LUMP SUM

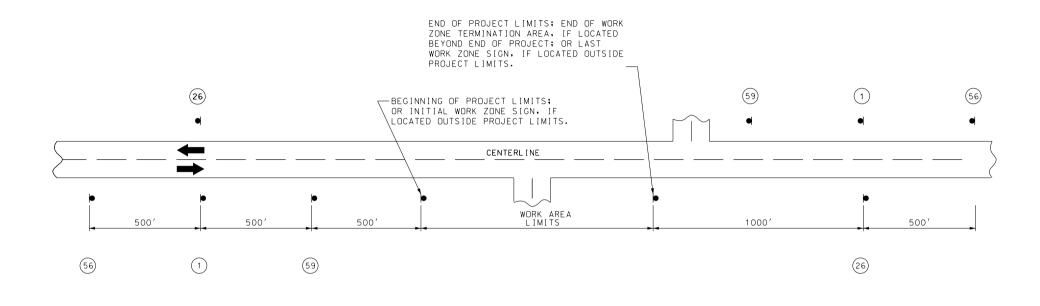
				SE	EAL COAT QUANTIT	IES	
LOG MILE	LOG	MILE	NET LENGTH	AVERAGE WIDTH	SEAL COAT, Aggregate grade _	EMULSIFIED ASPHALT SEAL COAT	REMA
			MILES	FEET	SY	GAL	
				TOTALS			

	FLAG	ASSEMBLIES
	QUANTITY	REMARKS
	EACH	
TOTAL		

4″ YELLOW		HIS MED DT BE CI A CER DOCUM	DNSIDE TIFIEC	RED	1	
S						
	DATE PREP					
				18 state MO		
	DIS	STRICT	SHEE	T NO 3		
		COU	INTY	-		
			NO.			
L BE IN ACCORDANCE		CONTR#			_	
L DE IN ACCONDANCE			E NO.		_	
					_	
4″WHITE s						
5	z					
	DESCRIPTION					
	ESCR					
	Ш				-	
	DATE					
L BE IN ACCORDANCE	AND TRANSPORTATION		ICTI	5102	636)	
	DRTA		J V C F		-275-6	
	ANSP(2 ME 2	CITY.	-888-	
IRKS	TR/		-	EFFERSON CITY, MO 65102	0T (1	
	NAY S	5 0			-888-ASK	
	н I СН	Ď		Ľ	1-88	
	UR I	C		۲		
	MISSOURI HIGHWAYS		2			
	Σ				-	
IMMARY OF QUANTITIES SHEET 1 OF 1						
	1				1	

IF A SEAL IS PRESENI UN IHIS SHEEI II HAS BEEN ELECIKUNICALLY SEAU

RE <

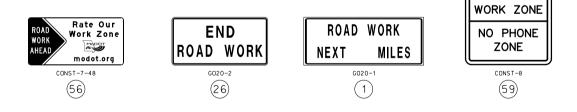


NOTES:

SIGN (1) AND (26) ARE ONLY USED ON PROJECT LENGTHS 2 MILES OR GREATER.

PROVIDE SIGNS IN EACH DIRECTION ON TWO-WAY HIGHWAY.

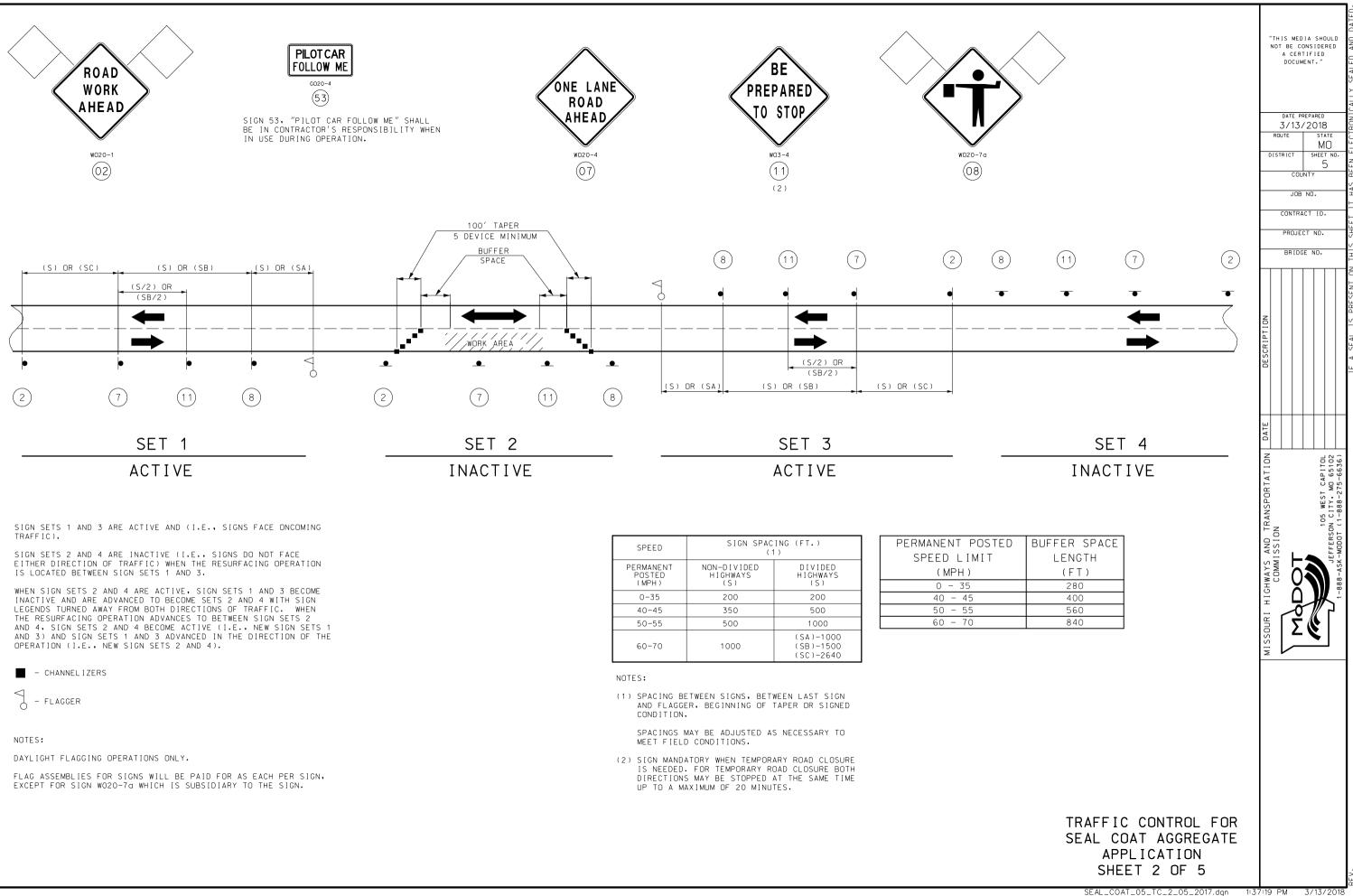
DISTANCE MAY BE ADJUSTED ACCORDING TO FIELD CONDITIONS.



DESCRIPTION	C		ID.	1
MISSOURI HIGHWAYS AND TRANSPORTATION DATE		MODOT	105 WEST CAPITOL	JEFFERSON CITY, MO 65102

TRAFFIC CONTROL SHEET 1 OF 5

SEAL_COAT_04_TC_1_05_2017.dgn 1:36:46 PM 3/13/20

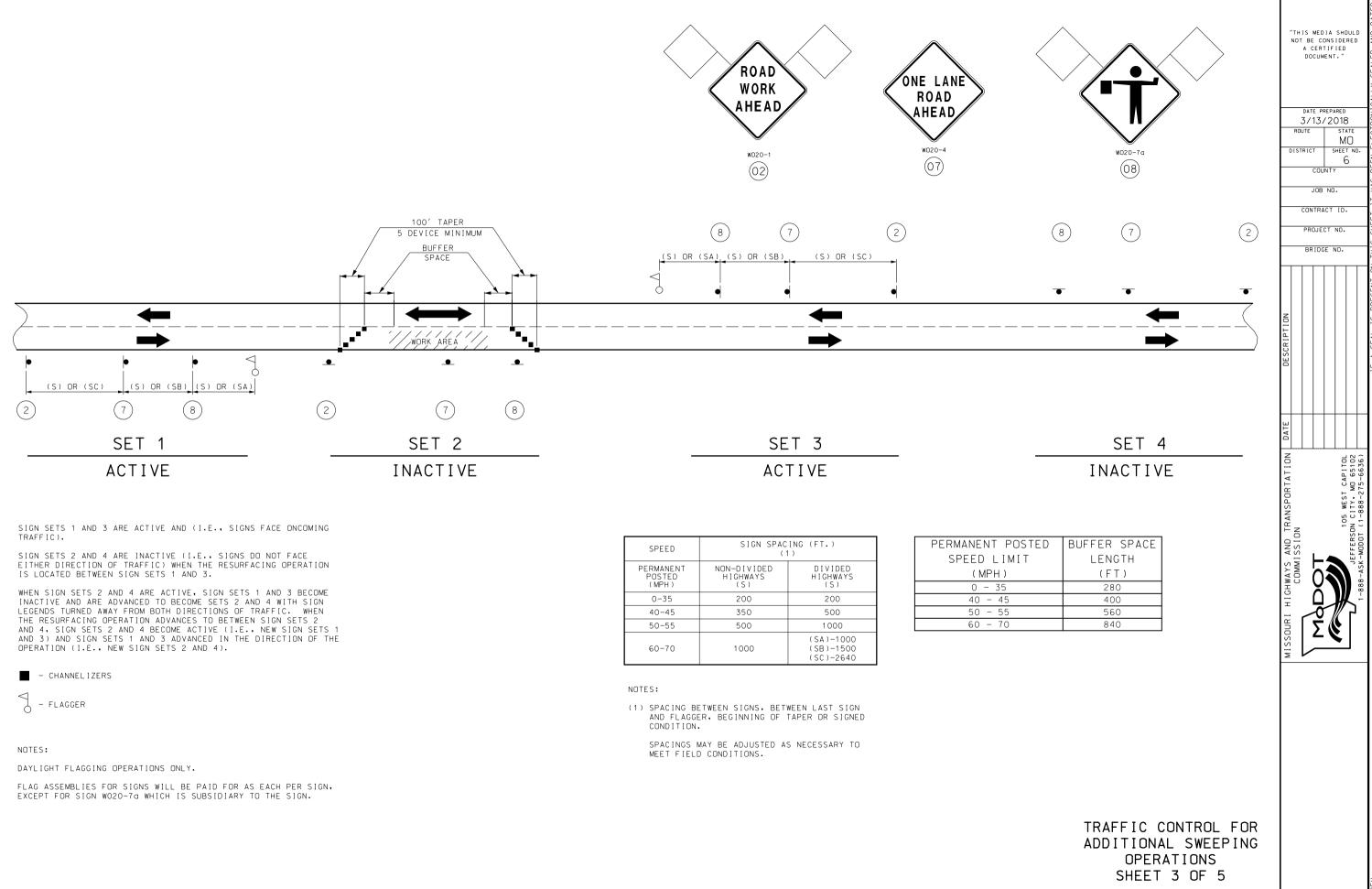


SPEED	SIGN SPACING (FT.) (1)				
PERMANENT POSTED (MPH)	NON-DIVIDED HIGHWAYS (S)	DIVIDED HIGHWAYS (S)			
0-35	200	200			
40-45	350	500			
50-55	500	1000			
60-70	1000	(SA)-1000 (SB)-1500 (SC)-2640			

PERMANENT POSTED	BUFFER
SPEED LIMIT	LEN
(MPH)	(F
0 - 35	28
40 - 45	4(
50 - 55	50
60 - 70	84

FAL COA

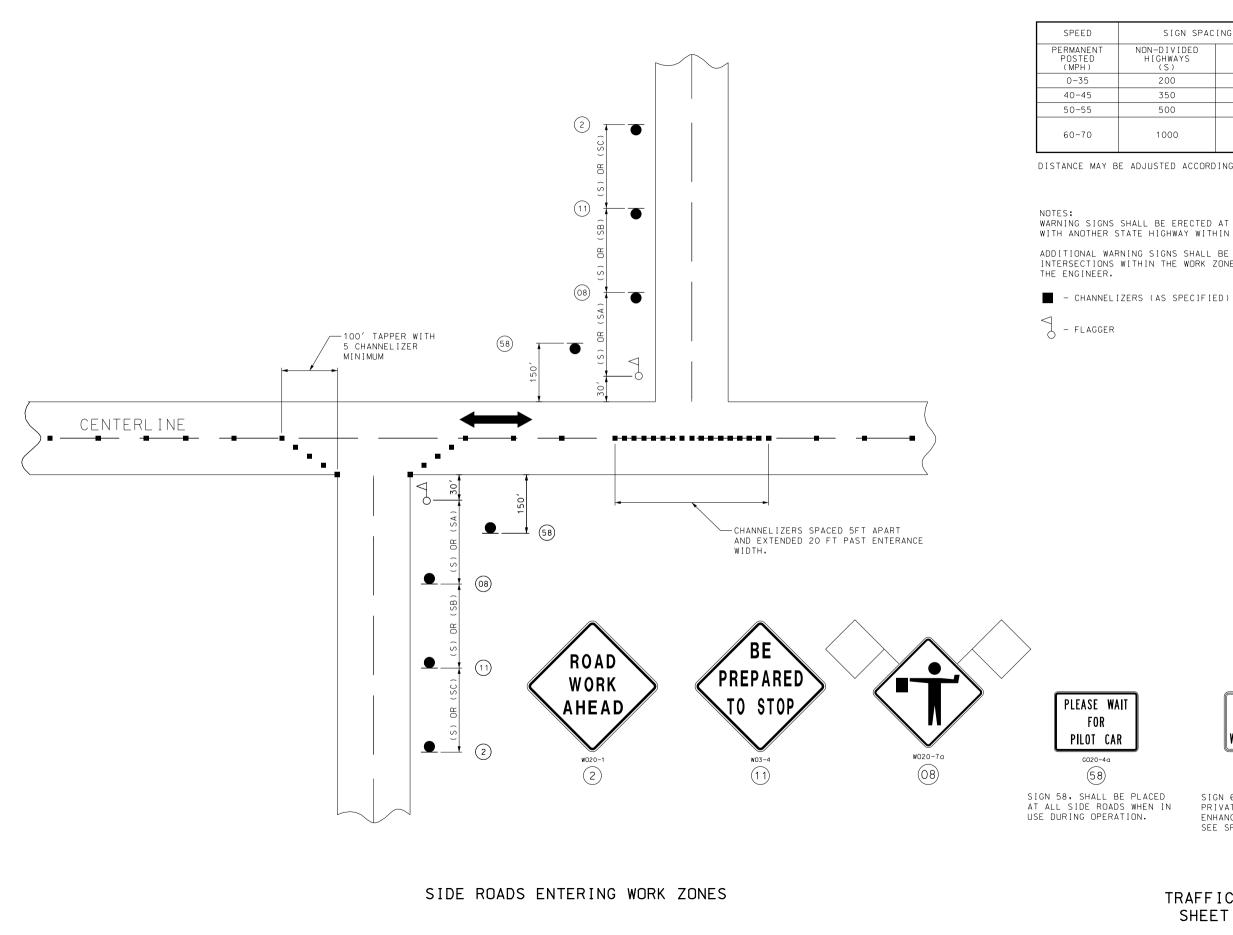
7.dgn



SPEED	SIGN SPACING (FT.) (1)				
PERMANENT POSTED (MPH)	NON-DIVIDED HIGHWAYS (S)	DIVIDED HIGHWAYS (S)			
0-35	200	200			
40-45	350	500			
50-55	500	1000			
60-70	1000	(SA)-1000 (SB)-1500 (SC)-2640			

PERMANENT POSTED	BUF
SPEED LIMIT	
(MPH)	
0 - 35	
40 - 45	
50 - 55	
60 - 70	

1:37:45 PM 3/13/20 FAL COAT '.dgn



SIGN SPAC	ING (FT.)
DIVIDED GHWAYS (S)	DIVIDED HIGHWAYS (S)
200	200
350	500
500	1000
000	(SA)-1000 (SB)-1500 (SC)-2640

DISTANCE MAY BE ADJUSTED ACCORDING TO FIELD CONDITIONS.

WARNING SIGNS SHALL BE ERECTED AT EACH INTERSECTION WITH ANOTHER STATE HIGHWAY WITHIN THE WORK ZONE.

ADDITIONAL WARNING SIGNS SHALL BE ERECTED AT OTHER INTERSECTIONS WITHIN THE WORK ZONE, AS DIRECTED BY

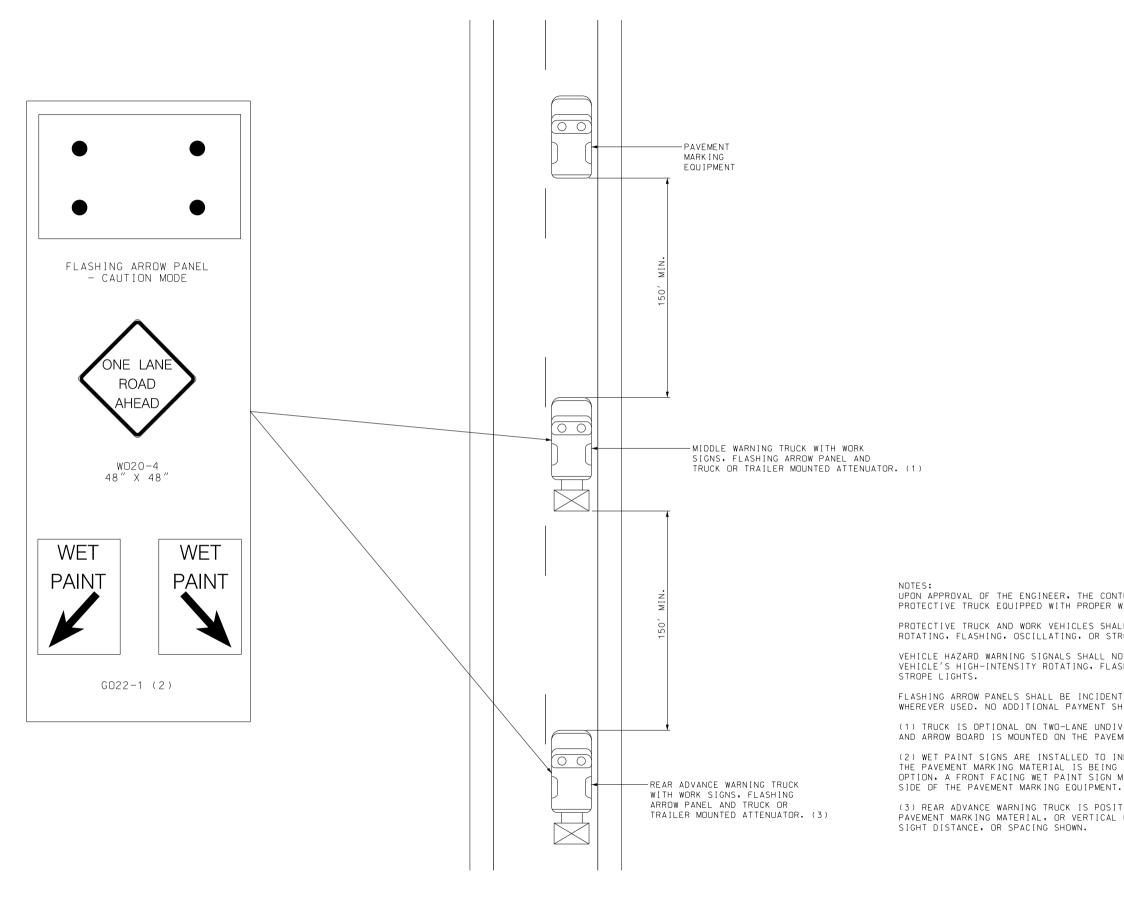


SPECIAL 60

SIGN 60, TO BE USED IN PRIVATE DRIVEWAYS TO ENHANCE WORK ZONE SIGNING. SEE SPECIAL PROVISIONS.

TRAFFIC CONTROL SHEET 4 OF 5

THIS MEDIA SHOULD NOT BE CONSIDERED A CERTIFIED DOCUMENT." DATE PREPARED 3/13/2018 ROUTE STATE MO DISTRICT SHEET NO. 7 COUNTY JOB NO. CONTRACT ID.							
		BR	IDG	ΕN	10.		_
DESCRIPTION							
DATE							
MISSOURI HIGHWAYS AND TRANSPORTATION	COMMISSION		MADOT		105 WEST CAPITOL	JEFFERSON CITY, MD 65102	1-888-ASK-MODOT (1-888-275-6636)



CENTERLINE/EDGELINE STRIPING ON TWO-LANE HIGHWAYS

	NDT BE A C	MEDIA SH CONSIDE ERTIFIEC CUMENT."	RED	
	3/1	3/2018) 8	
	ROUTE	- N	ate 10	
	DISTRICT		T NO. 8	
		OUNTY		
			(D.	
	CONTRACT II PROJECT NO BRIDGE NO			
	DESCRIPTION			
	DATE			
TRACTOR MAY PROVIDE ADDITIONAL WARNING DEVICES. LL DISPLAY HIGH-INTENSITY ROBE LIGHTS. OT BE USED INSTEAD OF THE SHING, OSCILLATING, OR TAL TO TRUCK MOUNTED ATTENUATORS,	MISSOURI HIGHWAYS AND TRANSPORTATION		JEFFERSON CUTY, MO 65102 1-888-ASK-MODOT (1-888-275-6636)	
HALL BE MADE.				
VIDED HIGHWAYS IF SIGNING MENT MARKING EQUIPMENT.				
NDICATE THE SIDE IN WHICH APPLIED. AT THE CONTRACTOR'S MAY BE INSTALLED ON THE LEFT				
TIONED AT THE NO TRACK POINT OF THE OR HORIZONTAL CURVES THAT RESTRICT				
TRAFFIC CONTROL SHEET 5 OF 5				
SEAL_COAT_08_TC_5_05_2017.dgn 1:38	B:45 PM	3/13	/2018	